Self Briefing Template

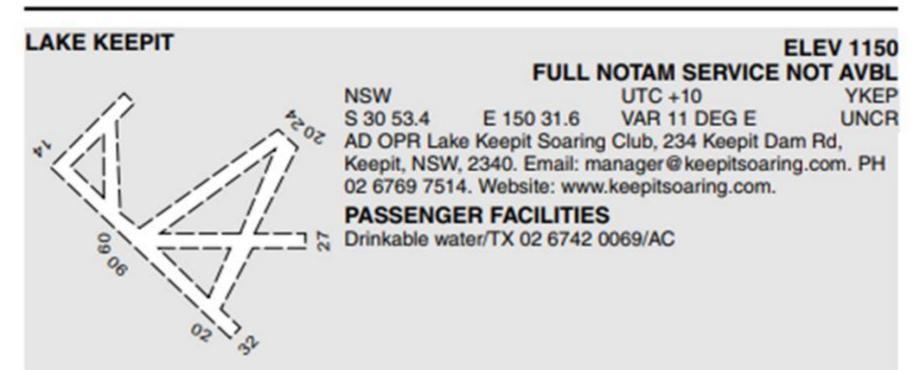
Sample of previous Self Briefings to show what should be included and how it can be presented to make it easier for Contest

Directors and to standardize the presentation.

Items in Red MUST be included.

Contents of this document

- 1. Index Page
- 2. Title Page
- 3. Airfield Layout, and information; elevation, runway orientation and numbers,
- 7. Contest Site Boundaries
- 10. Airfield layout showing;
 - a) Important buildings; Registration Office, Briefing Room, Technical Inspection, Café, Bar
 - b) Glider and Trailer Tie Down, and Container location
 - c) Scales
 - d) Vehicle Parking
 - e) Team Huts
 - f) Camping
- 16. Radio Frequencies to be used during the Contest
- 18. Map of Release areas
- 22. Map of Start Points
- 24. Map of Finish Ring
- 25. Diagram of how to grid, including route over scales
- 29. Take off and Landing Patterns for runways in use for;
 - Normal Launch
 - · Launch Failure
 - · Direct landing
 - \cdot Circuit
 - \cdot How to leave the runway



ATS COMMUNICATIONS FACILITIES

FIA BRISBANE CENTRE

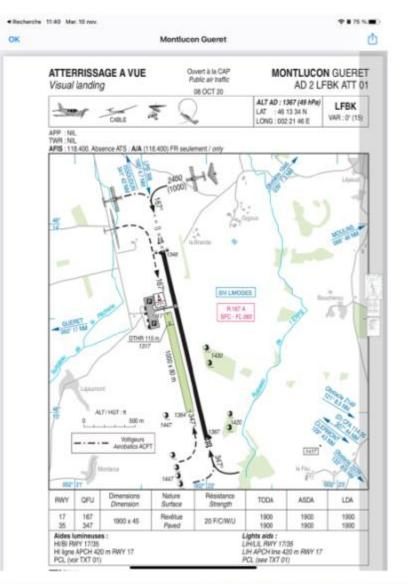
127.1

CTAF 132.25

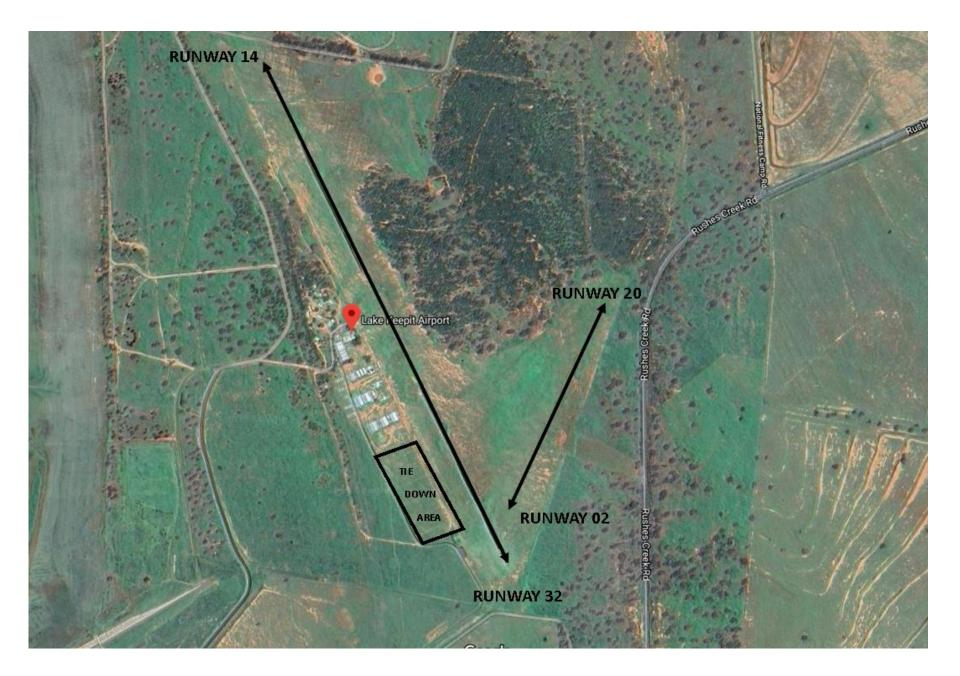
ADDITIONAL INFORMATION

- To maintain communications with other ACFT, please call 132.25 callsign "Keepit Base".
- Kangaroo hazard exists.
- Gliding OPS Winch Launching.

CHARTS RELATED TO THE AERODROME WAC 3357.

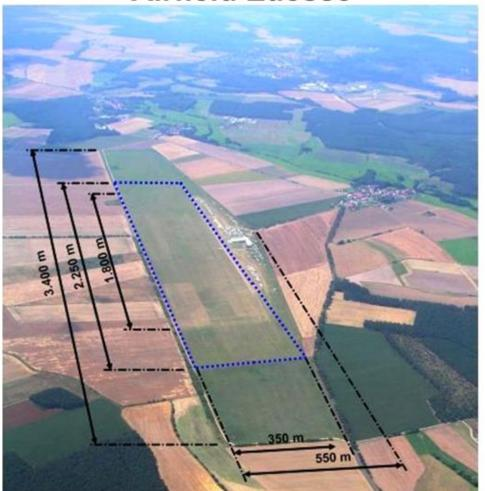


Competition site	Montluçon-Guéret Airfield	
ICAO code	LFBK	
Coordinates	46°13'34" N 002°21'46" E	
Frequency	118,400 Mhz	





Airfield Luesse



Contest Site Boundary



ANNEX

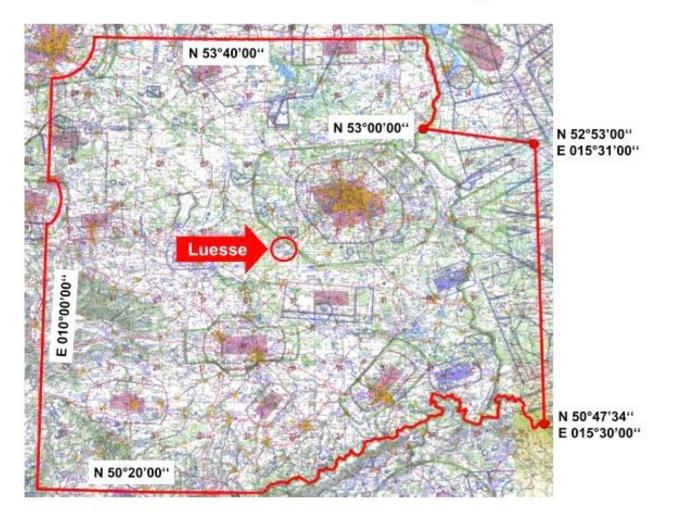
Contest Site Boundaries





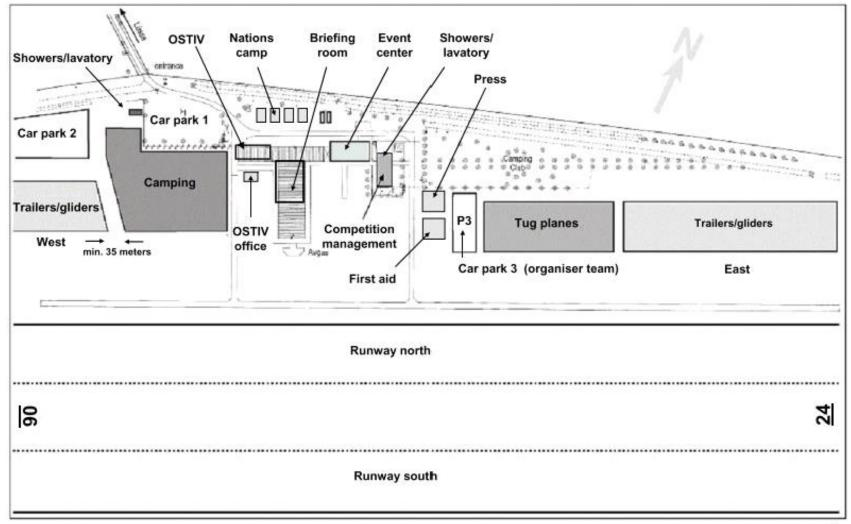


Contest Area Boundary









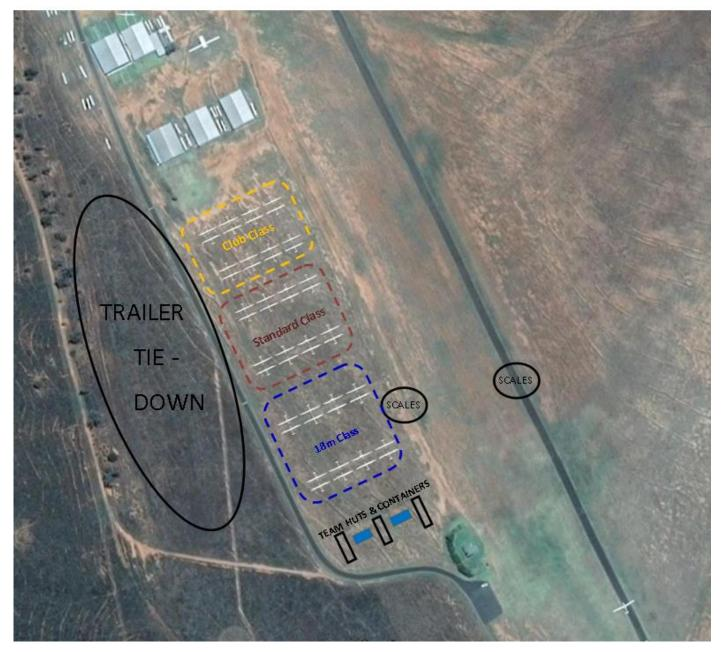




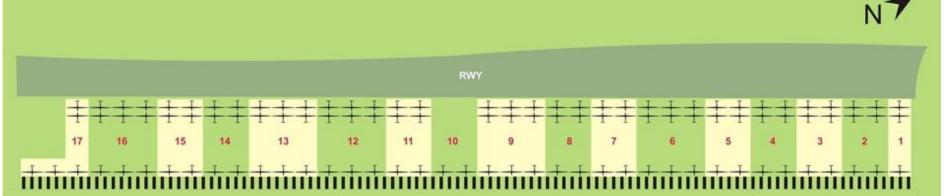




GLIDER TIE DOWN



DETAIL PARKING PLACE FOR GLIDERS & TRAILERS



place	country	gliders
1	ROMANIA	3
2	UNITED STATES	6
3	CZECH REPUBLIC	6
4	ITALY	5
	ARGENTINA	1
5	AUSTRIA	5
	SERBIA	1
6	GERMANY	9
7	AUSTRALIA	4
	SOUTH AFRICA	2
8	SLOVAKIA	6
9	UNITED KINGDOM	4
	DENMARK	4
	UKRAINE	1
10	SPAIN	2
11	RUSIA	3
	SWEDEN	3
12	FRANCE	8
40	BRAZIL	1
13	FINLAND	4
	HUNGARY	1
14	NEW ZELAND LATVIA	5
14	BELARUS	1
15	POLAND	6
16	SLOVENIA	4
10	NETHERLAND	4
17	BELGIUM	4
	SWITZERLAND	2
	OTTILLIUMAD	-





Radio FREQs allocated for flight safety



For group of teams next frequencies are allocated

122,70 MHz - Romania, Russian Federation, Hungary, Latvia, Serbia
123,30 MHz - United States, United Kingdom, New Zealand, Australia,

>123,35 MHz - Czech Republic, Slovak Republic, Slovenia

>123,40 MHz - Austria, Germany, Switzerland

>123,50 MHz - Italy, South Africa, Ukraine, Belarus, Poland

▶123,55 MHz - Argentina, Spain, France, Belgium, Brazil

>123,60 MHz - Denmark, Finland, Sweden, Netherland

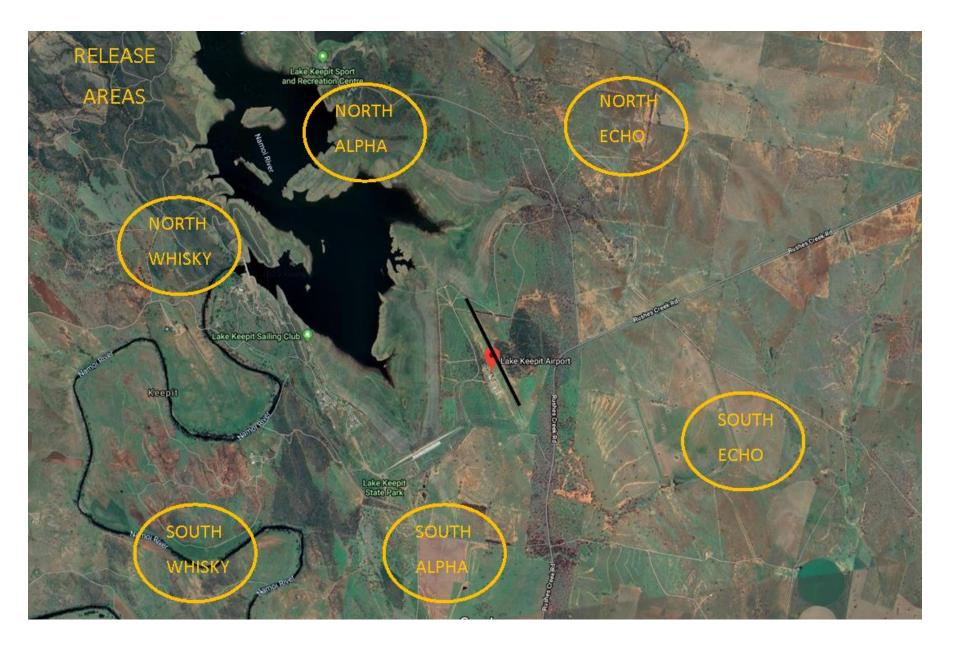
WGC2017 RADIO FREQUENCIES

Teams may use the two official competition frequencies and the allocated frequencies listed below.

COMPETITION FREQUENCIES

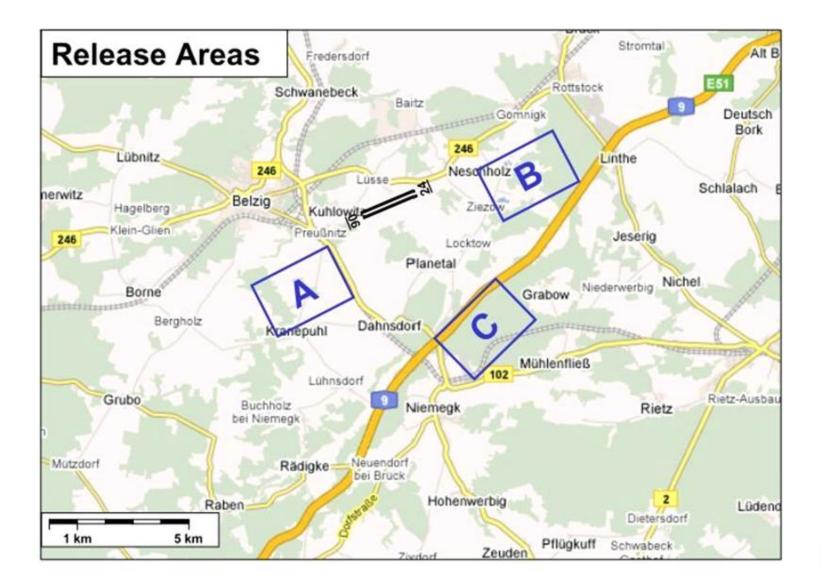
- •BENALLA CTAF 125.600 Mhz [Launch, Finish, taxi]
- •BENALLA BASE 122.025 MHz [Start radio, Operation calls, Safety frequency]
- TEAM RADIO FREQUENCIES.

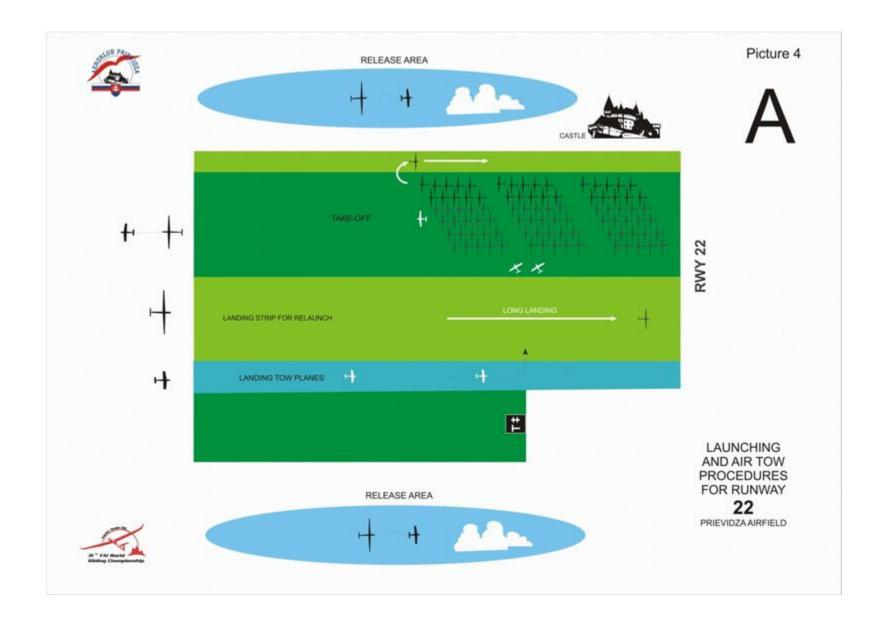
Argentina	122.625
Australia	122.675
Austria	122.725
Belgium	123.325
Canada	123.475
China	123.525
Czech Republic	123.650
Denmark	123.675
Finland	124.475
France	124.825
Germany	127.325
Great Britain	127.375
Hungary	127.475
Italy	127.525
Japan	127.625
Lithuania	127.975
Netherlands	129.125
New Zealand	129.325
Norway	129.525
Poland	130.225
Russia	130.775
Serbia	134.725
Slovakia	134.775
Slovenija	134.825
South Africa	135.875
Sweden	136.025
Switzerland	136.225
USA	136.425

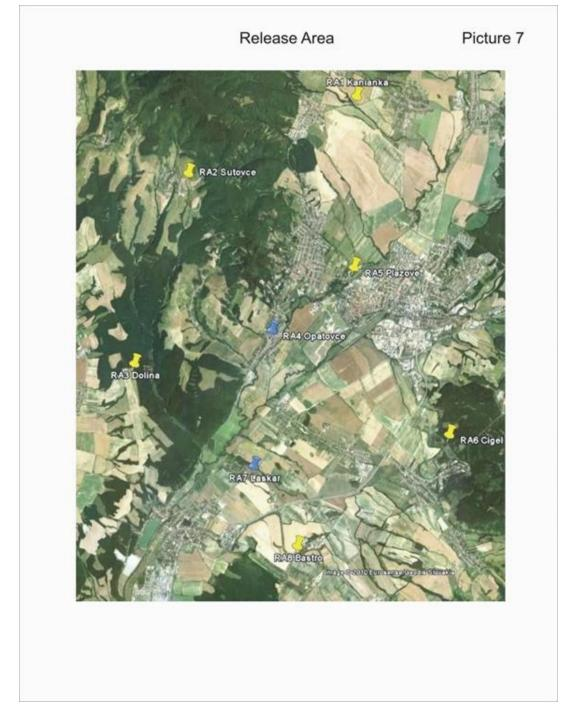




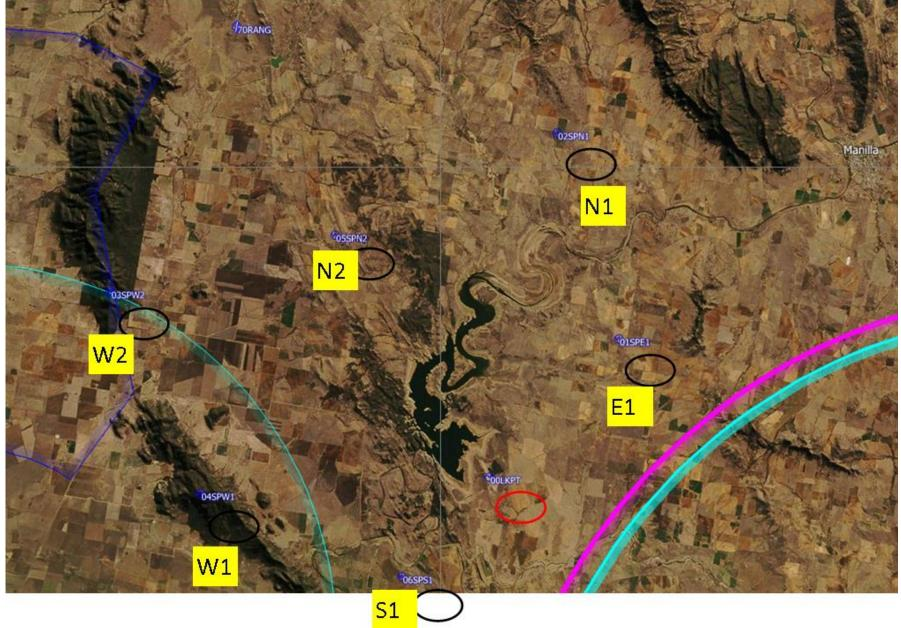








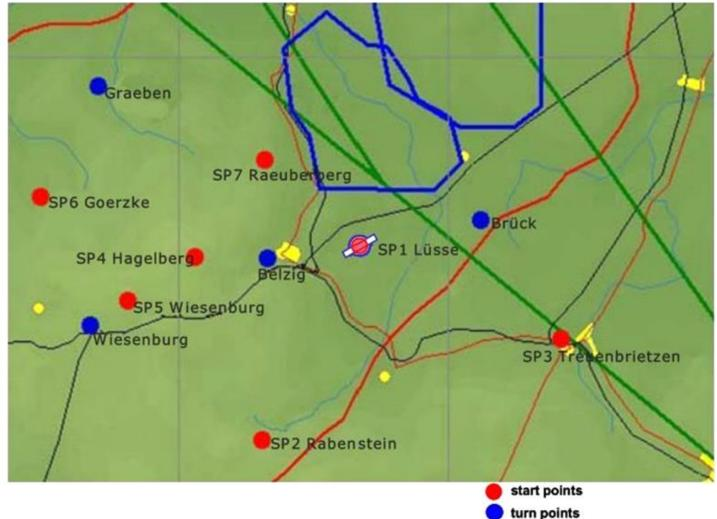
START POINTS







Start Points



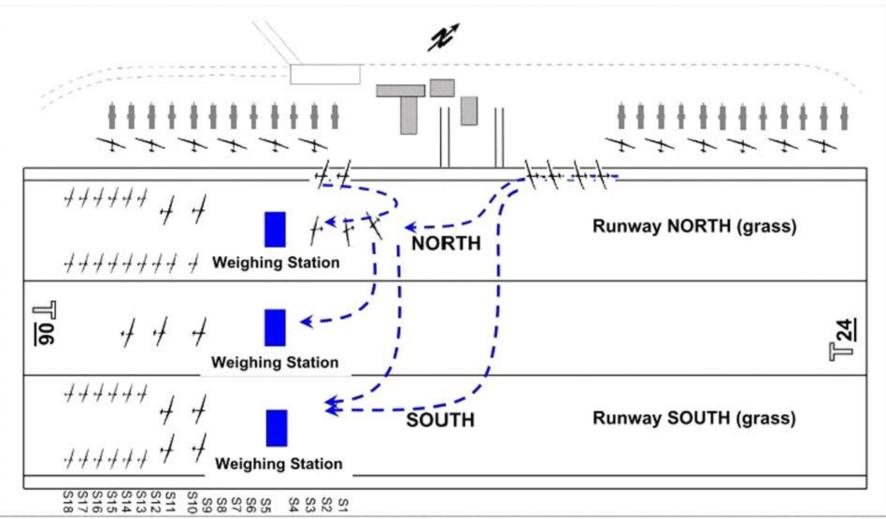


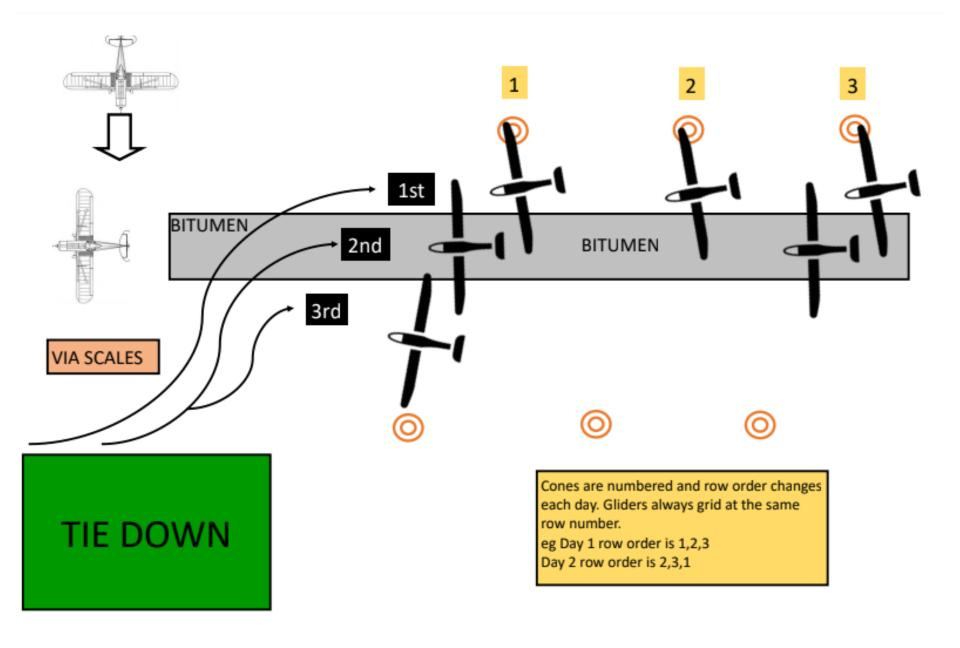




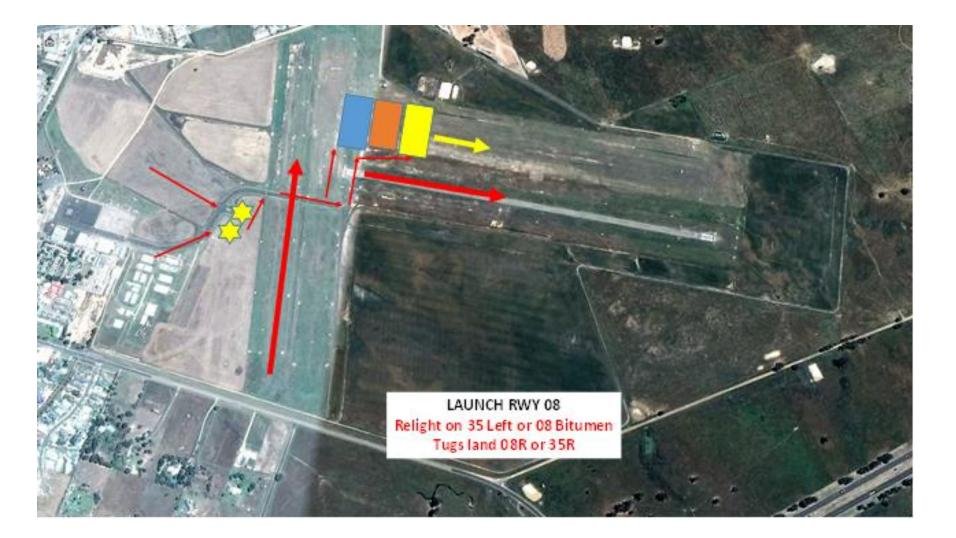


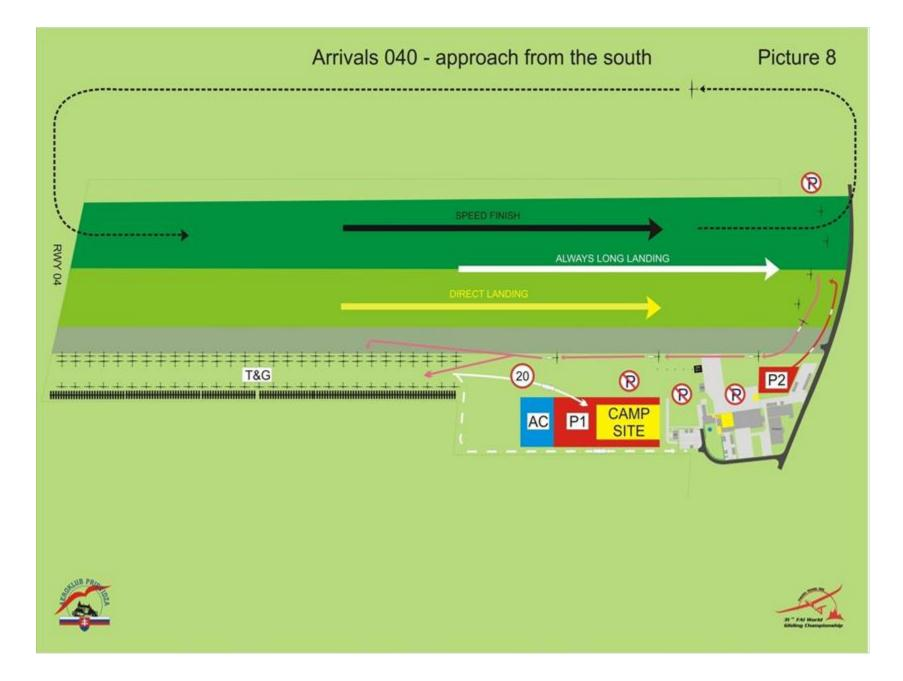
Weight check





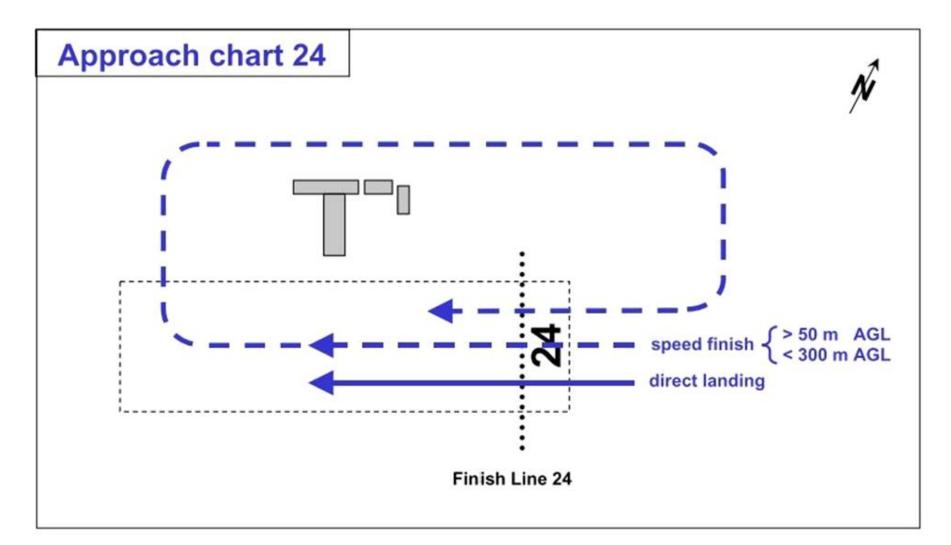


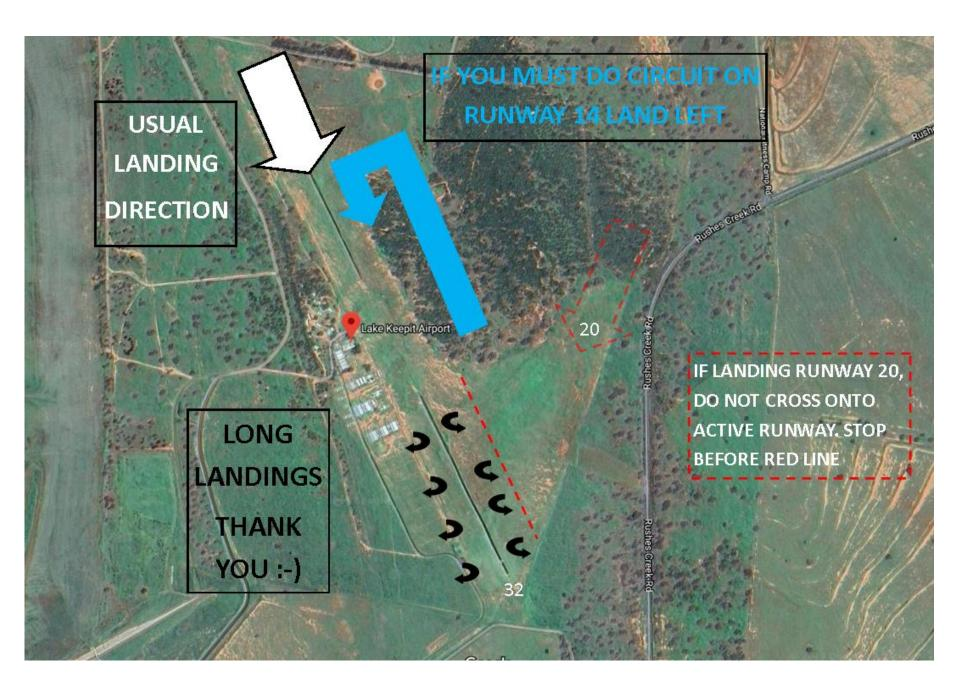
















Glider retrieving procedure Watch out for landing gliders !

