### European Microlight Championships 2025

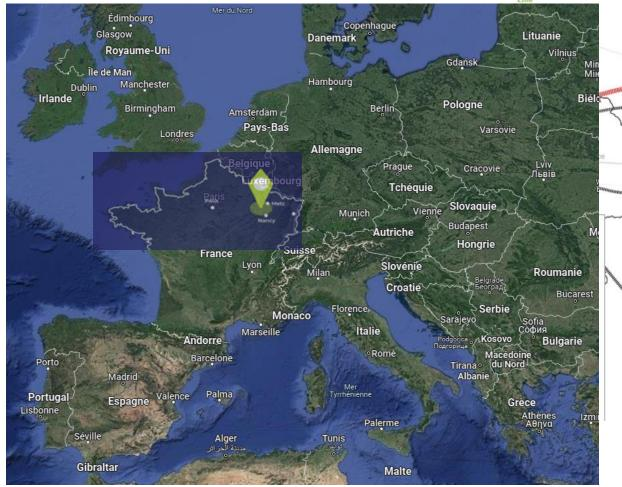


#### Where is Chambley?



#### Easy to acces:

Highway, trains, flight, central Europe localisation





Key figures of Airfield LFJY

Few figures, Chambley is

- ➤ Airfield surface more than 500 hectares
- ➤ 2 huge, recent and functional hangars (more than 2400m2 each)
- > Large space, all equipment
- > Runway: 05R/23L2100m X 45 m paved
- > 05C/23C 770m X 80m grass
- > 05L/23R 660m X 18m paved dedicated for Competition tasks





# Commodities in Chambley structure

Mechanical tools, power, Gas station (UL91) on site UnLead95 etc...complete support to practice Microlight in comfortable and safety conditions.

Office room dedicated for the Championship.

Wi-Fi, kitchen, cafe machine and bar all day on site

On site local camping and accommodation for competitors and staff possible.

Hotels or private sites proposed around airfield (list will be spread)

Restaurant close to runway for competitors and staff.



## WMC 2025 in Chambley: Description



Iconic place with numbers of historical aerial events: former OTAN airfield, then military place and finally public activities

Many and famous events like Mondial Air Balloon every 2 years (more than 100 000 people), French Federation Championship Microlight and Paramotor, large events ...

Authorities and Public services are deeply connected with the Chambley structures and Team

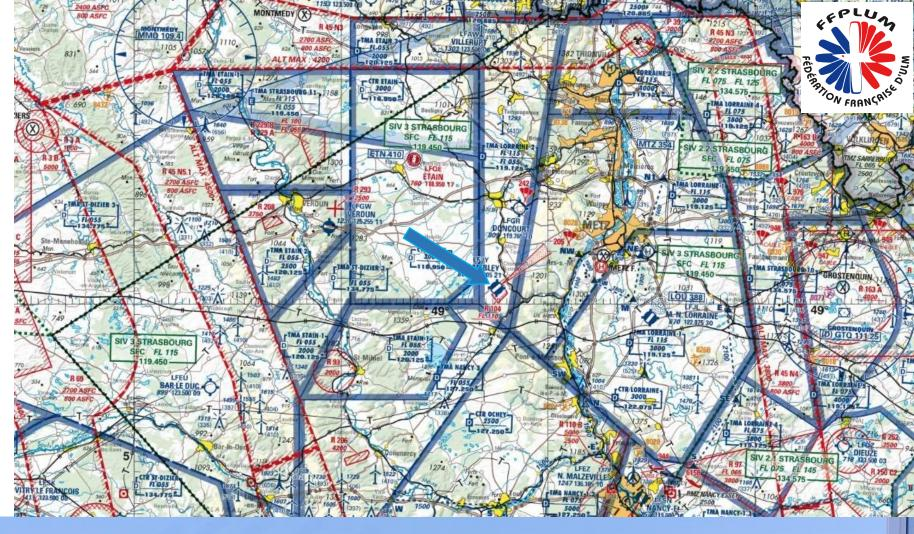


#### Airspaces

As Airfield authorities are close with DGAC (French Regulation),

specific and temporary rules will be settled for championship in Chambley.

Dedicated working and local group will be defined for these aspects





## Organisation Team





Championship Director

Laurent RAPITEAU

Former International Microlight
Champion



Assistant

Georges MONIER

Former International Microlight
Champion



Scoring

Christophe LEFOULON

Microlight Pilot Creator of ACOL system



Chief Marshals

Georges HUMEAU

Member CRULM

Regional Comitee





#### TASKS:

The task catalogue will be based on FAI Local regulation rules.

• To limit our impact on environment, we will build shorter tasks on flight time, and limited high speed tasks.





#### MAPS

• FFPLUM is using since decade the IGN's (Institut Géographique National) Maps for regional and national competition.

Scale: 1/250 000eme

- It's precise and accurate, linked to our ACOL software system
- Specific Flight zone will be defined;



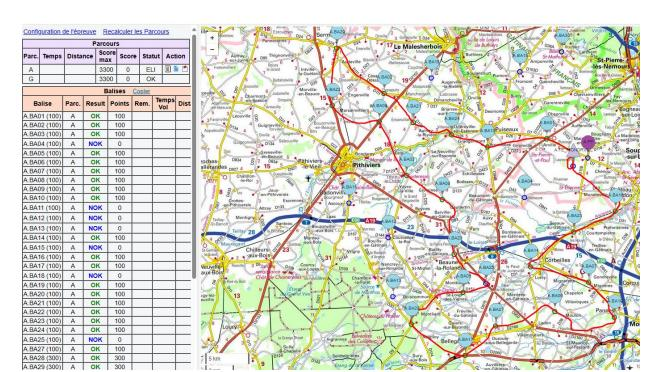


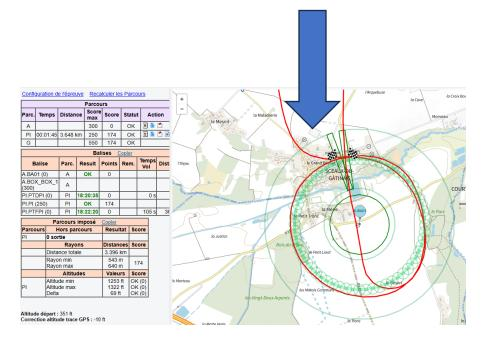




# Software for scoring : ACOL

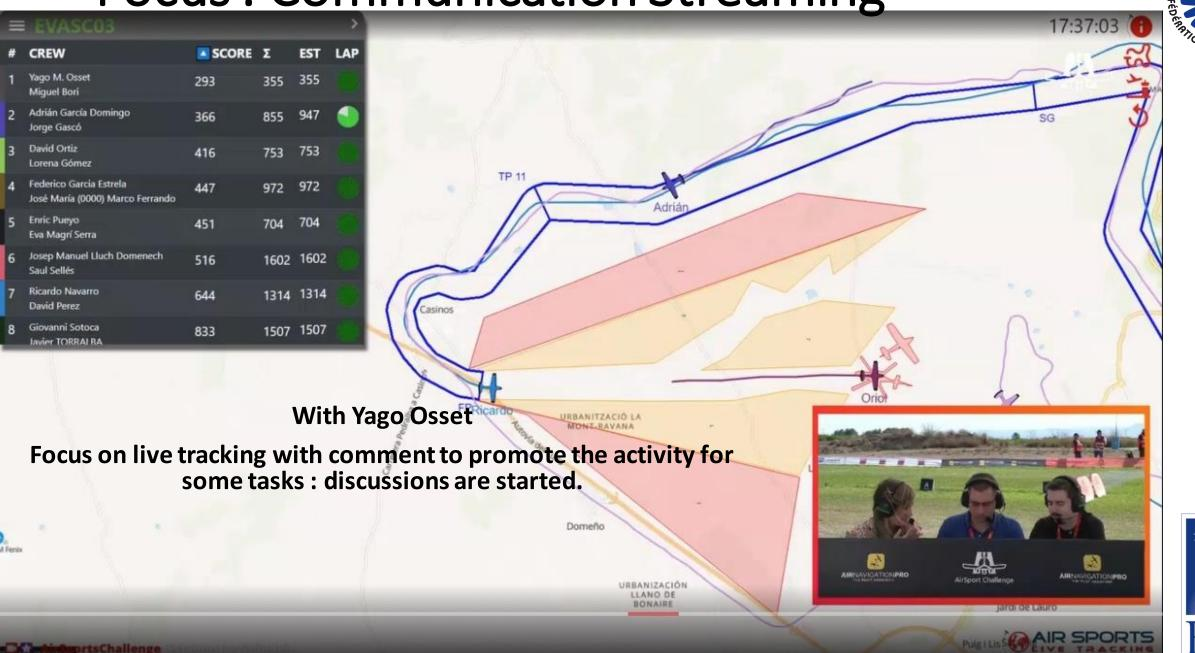
- Used for several years in France, for regional and national competition (ClassicClass and PPG) the ACOL has long experience in a sportive context. It's a bespoke built software created and managed by C.LEFOULON
- The software is adapted to use and launch all FAI tasks, with a fast and reliable correction's system. Export to a dedicated website, access for team leader for scrutinise the tasks
  - Can integrate all tasks even the new one, (UK Circle task).







Focus: Communication Streaming





## Target Dates



Monday 28th of July, Airfield Open for Set up and Arrivals



Wednesday 30th of July,



Thursday 31th of July, Official practice Tasks



Friday 1st of July,
Practice continues



Saturday



Sunday 3rd August, Medal ceremony and closing celebration







#### Pilot entry fee:

500€ before fixe date (to be defined)

550€ after

Team Leader / Assistants fee: 100 €

- Complete navigation maps pour pilots
- Official competition goodies (Cap, T shirts, stickers)
- Camping on site
- Toilet / shower / rubbish facilities
- Site security
- Special event on final evening
- Activities in case of unfavourable conditions



